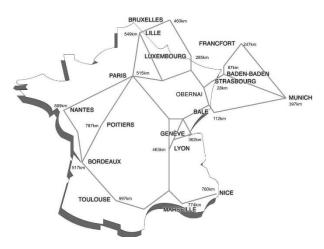
# le colombier

# How to get there ?

#### By car:

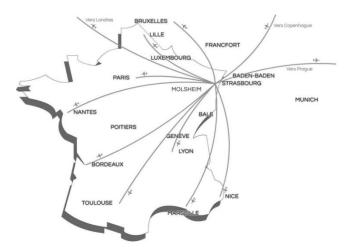
On the motorway A352, exit at Obernai, follow into the direction towards the city centre. The hotel is located in the Old Town; the Market Square is just a few steps away. Reserve a parking space well in advance as spaces are limited. GPS coordinates: 48.4616933 7.4819419

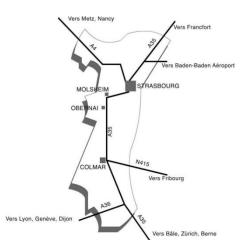


## By train:

Across from the train station you can take the minibus Obernai "Pass'O" (during the week it departs every 30 minutes from 6:30 to 19:00, Saturday and Sunday: 8:30 to 17:30 every hour, price 0,50 € / person), stop "Hôtel de ville".

The hotel is located 50 meters from the City Hall.





The journey by minibus takes about 5 minutes. From the station you can reach the hotel on foot in 10 to 15 minutes.

### By plane:

From the airport by taxi the trip takes about 20 to 30 minutes (traffic permitting). Price about 35 €.

